

### WAL (We Are Learning):

• about how the Roman empire changed over time

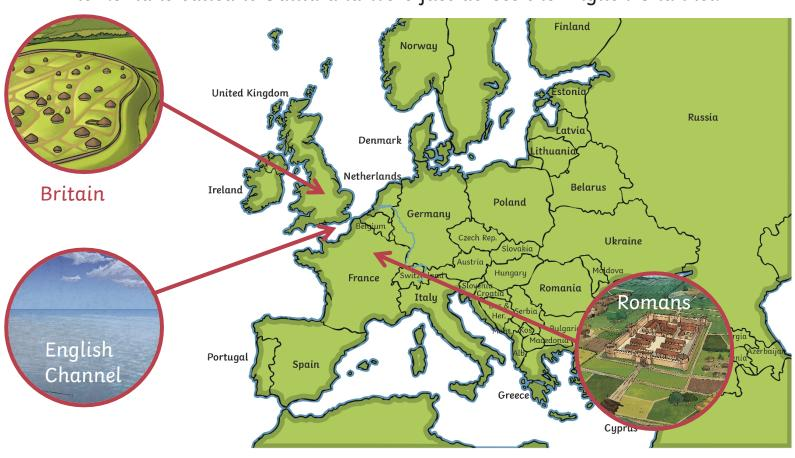
#### Success Criteria

• I can use maps to show how the Roman empire spread from 800 BC to AD 305.

#### What Do You Know?

In 55 BC, the Romans already ruled the country that we know today as France.

The Romans called it Gallia and were just across the English Channel.



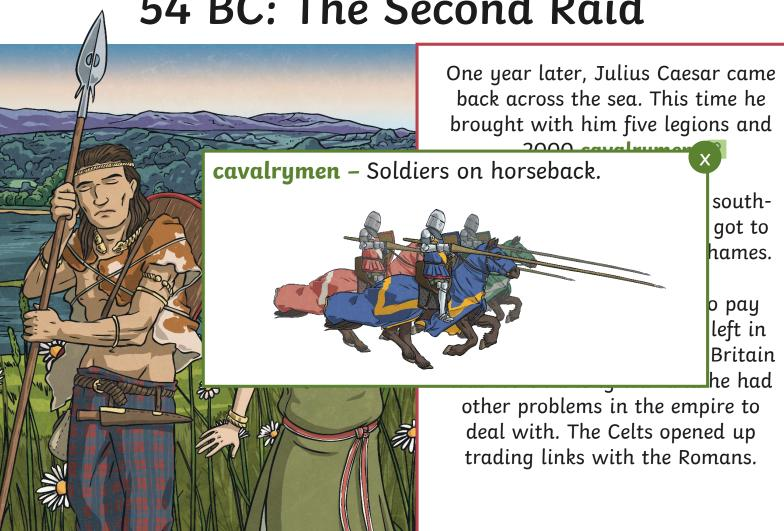
### 55 BC: The First Raid

lin.

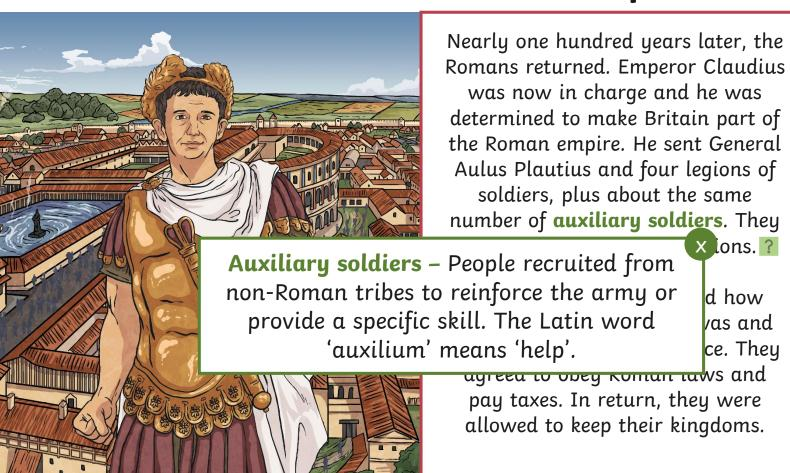
the





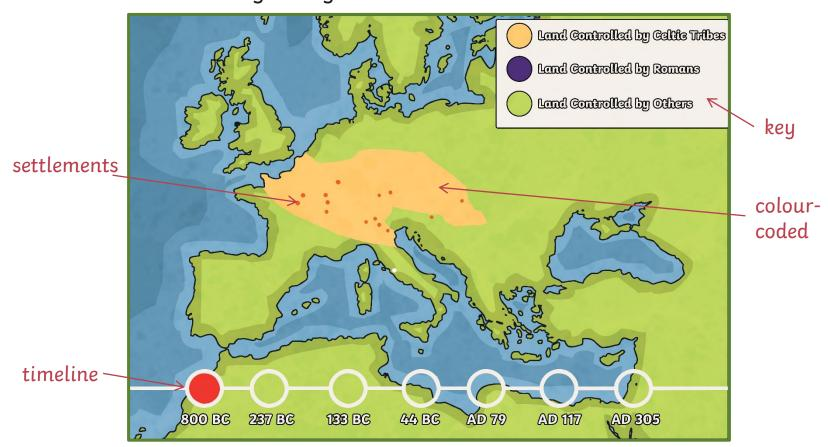


### AD 43: The Third Attempt

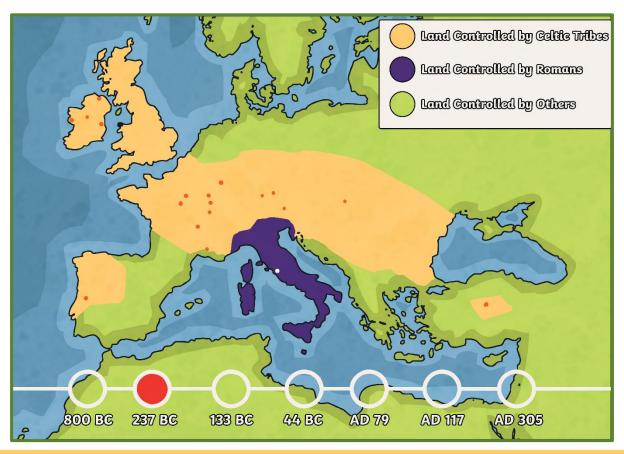


Whole Class

What features do you notice on this map? What can you say about who owned land in 800 BC?



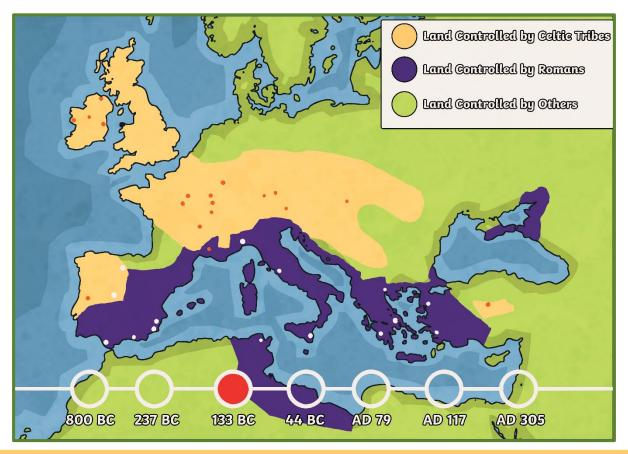




?

What do we notice now in 237 BC?

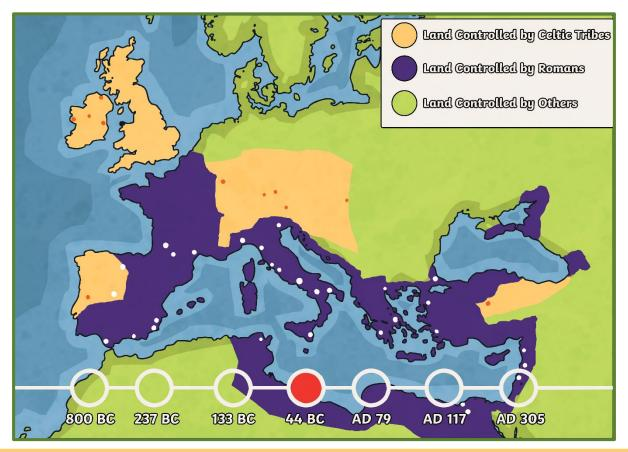




?

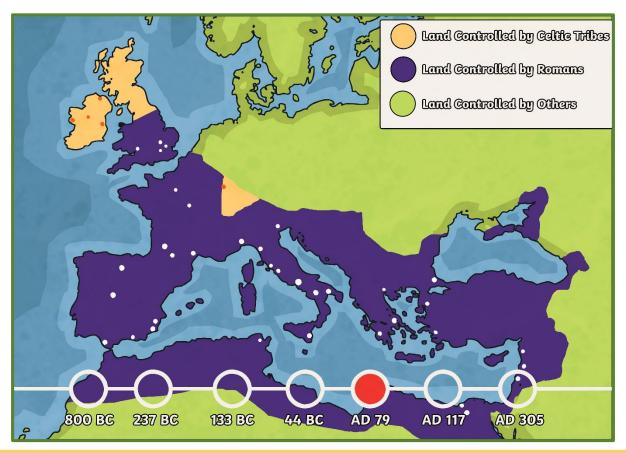
What has changed by 133 BC?





What do you think is most significant about this map?

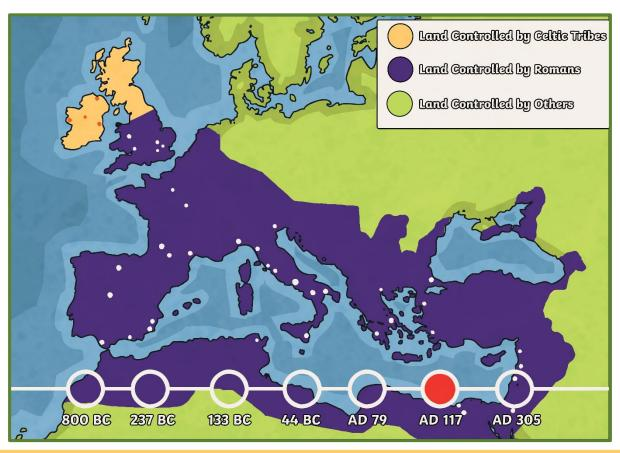




?

What can we say about the Celts in AD 79?

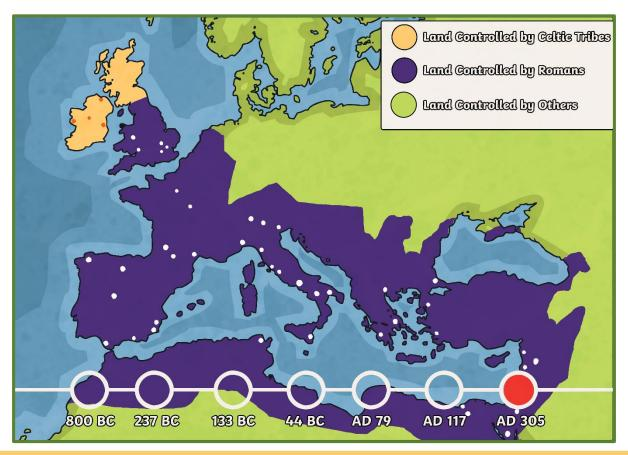




?

What can we say about the Celts in AD 117?





Where in the UK are the most important Roman cities?





Your challenge is to use the maps to show the spread of the Roman empire.

> Use the Roman Empire Celts and Romans Map sheet and two different coloured pens, one to represent the Celts and one to represent the Romans.

Follow the instructions to show the spread of the Roman Empire and then check your work on the answer sheet at the bottom.

Star challenge: Use maps or atlases to help you work out which countries were taken over by the Romans

### Aim

• I can explain the spread of the Roman empire and recall key facts about the invasion of Britain.

#### Success Criteria

• I can use maps to show how the Roman empire spread from 800 BC to AD 305.

